The evolution of Halls Creek Narrows, Capitol Reef National Park, UT Luke Dohm and Sierra Heimel (advised by Ray Kenny) Fort Lewis College Department of Geosciences



Research Question

The purpose of this study was to decipher the geomorphic history, origin and processes of the entrenched meanders of Halls Creek Narrows incised into the sloping limb of the Waterpocket Fold monocline and propose a hypothesis for how this unique geomorphic feature was formed.

Introduction

Halls Creek Narrows is a meandering slot canyon incised into the sloping limb of the Waterpocket Fold monocline. Halls Creek:

- Is a strike valley drainage system developed along the Waterpocket Fold
- Presently follows the Carmel / Navajo Fm contact Departs from the strike valley and flows for ~2km through the entrenched
- meanders of Halls Creek Narrows.





Figure 1. Aerial view of an entrenched meander, Figure 2. Inside Halls Creek Narrows. Halls Creek Narrows. (Photo by F. Lanting)



(Photo by R. Kenny)

Background

- Waterpocket Fold produced from Laramide uplift of the Colorado Plateau
- Overlying, flat-lying strata were draped along the fold and dip sharply down along the fold axis Conjugate jointing in the Navajo and the other lithologic units display well-
- documented internal Riedel shear structure geometries (Ahlgren et al, 2000; Roznovsky, 2001)
- Jurassic stratigraphy in the study area (see Fig. 3)
- flowing against bedrock dip (Harden, 1990)
- 2012)

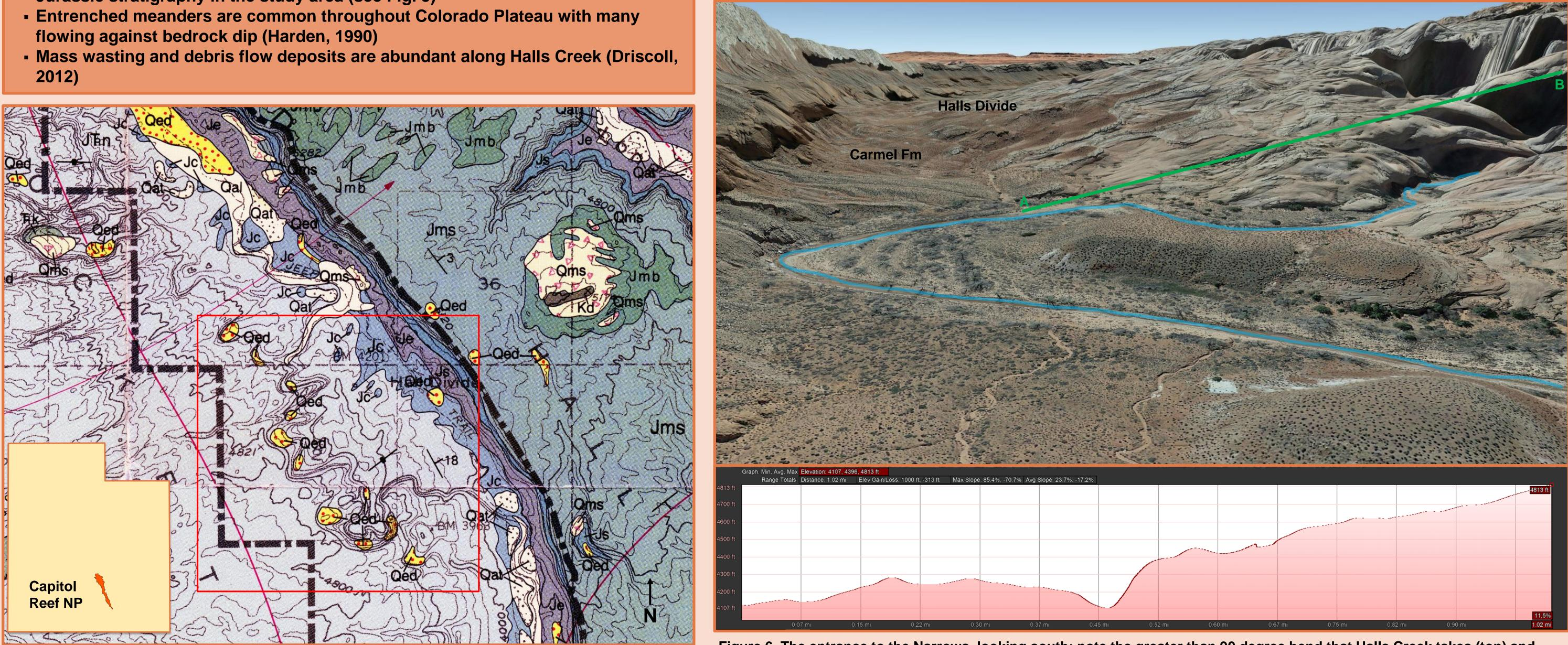


Figure 3. Geologic map of study area, Deer Creek Quadrangle, Capitol Reef National Park, UT (Driscoll, 2012).



Figure 4. Digital elevation model with draped hillshade.

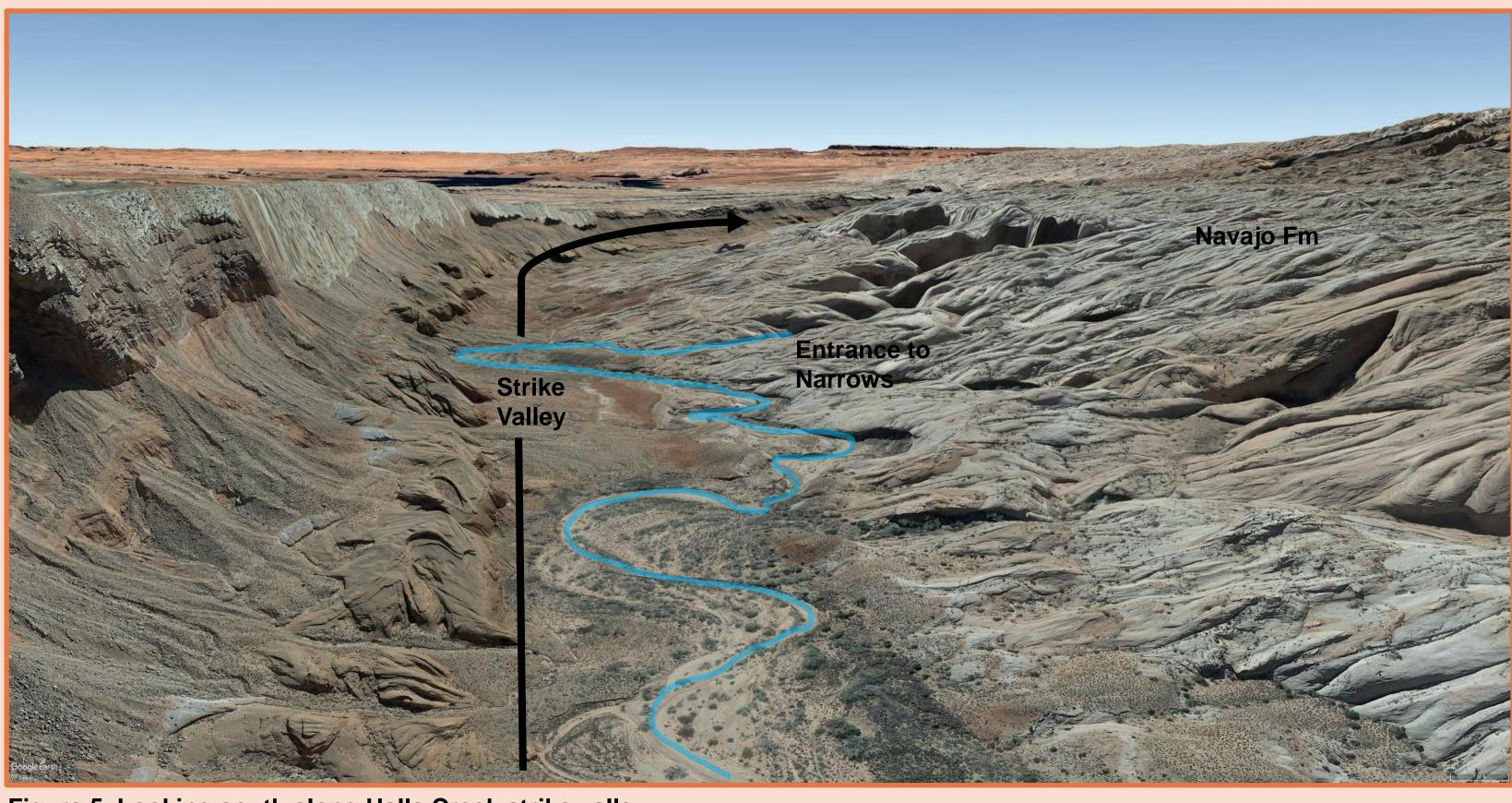


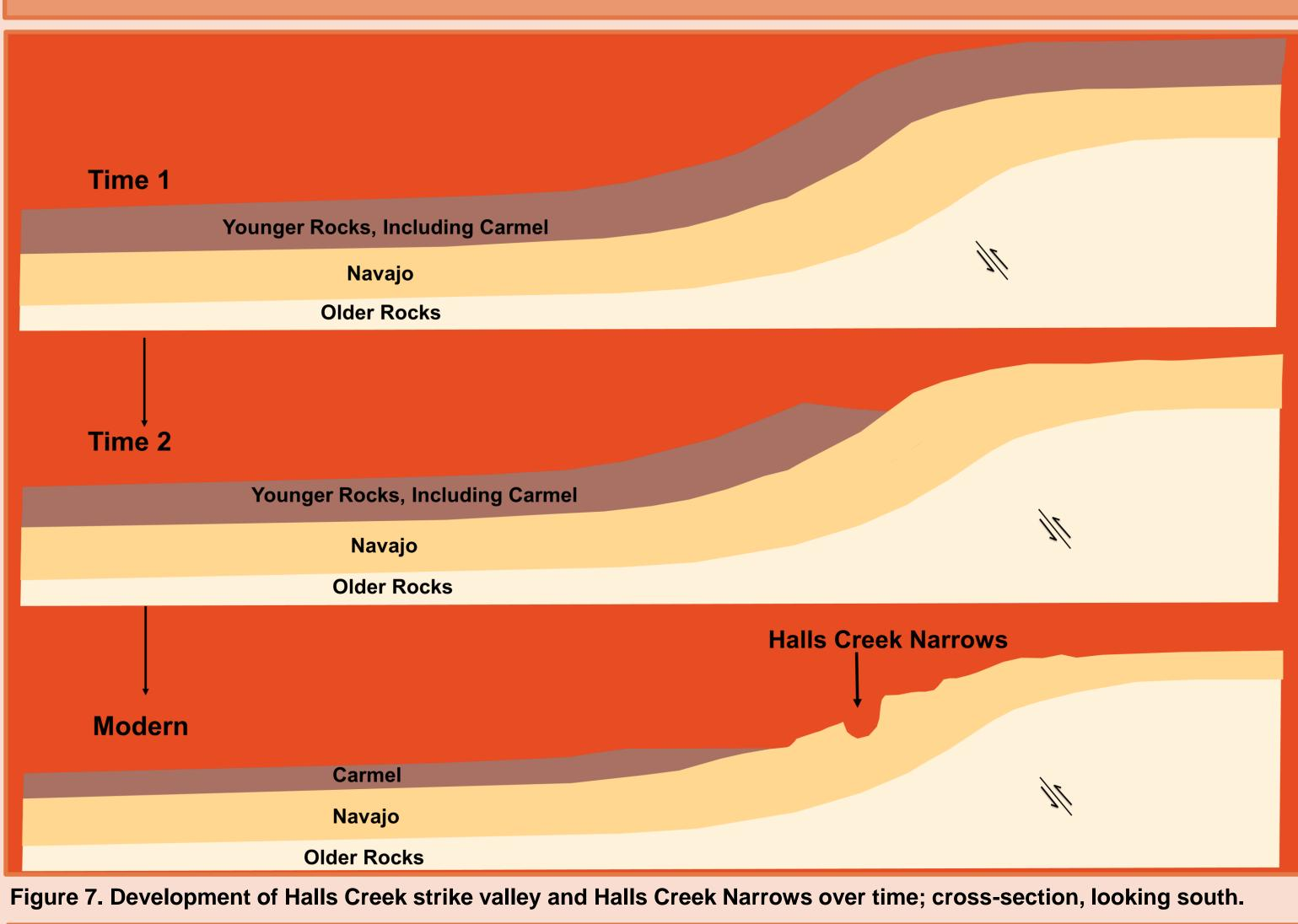
Figure 5. Looking south along Halls Creek strike valley.

Figure 6. The entrance to the Narrows, looking south; note the greater than 90 degree bend that Halls Creek takes (top) and elevation profile A-B (bottom)

					4813 ft
~/					
					11.5%
0.6	7 mi 0.7	5 mi 0.82	2 mi 0.91	0 mi	1.02 mi

> Superposed meanders:

- on the underlying strata.
- Occur where the fold limb has a gentler dip
- rates of incision
- superposition.
- > And mass wasting diverted creek up-dip:
- Narrows
- since incision began:



Halls Creek Narrows has a multi-genetic geomorphic history: Superposition and entrenchment of meanders with structural and lithological controls Diversion of Halls Creek into the sloping limb of Waterpocket Fold

Ahlgren, S. 2001, The nucleation and evolution of Riedel shear zones as deformation bands in porous sandstone: Journal of Structural Geology, 23(8), 1203-1214. Ballas, G., Soliva, R., Sizun, J., Fossen, H., Benedicto, A., & Skurtveit, E. 2013, Shear-enhanced compaction bands formed at shallow burial conditions; implications for fluid flow (Provence, France): Journal of Structural Geology, 47, 3-15.

Driscoll, N. 2012, Geologic Map of the Deer Point Quadrangle, Garfield County, Utah: All Theses and Dissertations. 3276. Harden, D. 1990, Controlling factors in the distribution and development of incised meanders in the central Colorado Plateau: GSA bulletin. Katz, Y., Weinberger, R., & Aydin, A. 2004, Geometry and kinematic evolution of Riedel shear structures, Capitol Reef National Park, Utah: Journal of Structural Geology, 26(3), 491-501. Mollema, P. N., Aydin, A., & Pollard, D. D. 1998, The Influence of Structural Position and Lithology on the Fracture Distribution in the East Kaibab Monocline, SE Utah: Implications for Fluid Flow Properties: Proceedings of the International Conferences on Basement Tectonics Basement Tectonics 12, 277-278.

Rogers, C. M., & Engelder, T. 2004, The feedback between joint-zone development and downward erosion of regularly spaced canyons in the Navajo Sandstone, Zion National Park, Utah: Geological Society, London, Special Publications, 231(1), 49-71.

Roznovsky, T. A., & Aydin, A. 2001, Concentration of shearing deformation related to changes in strike of monoclinal fold axes: the Waterpocket monocline, Utah: Journal of Structural Geology, 23(10), 1567-1579.

canyons: Geomorphology, 214, 465-484.

Tindall, S., & Eckert, A. 2015, Geometric and mechanical-stiffness controls on jointing in cataclastic deformation bands: Journal of Structural Geology, 77, 126-137.





Hypotheses

Inherited meanders from higher, now eroded alluvial surfaces were superimposed

Possibly set up in the Pleistocene when pluvial conditions would have increased

Possible controlling variables of incised meanders include channel gradient, drainage area, average bedrock erodibility, and bedrock structure (Harden, 1990). Because incised meanders are clearly able to modify their geometry in response to changes in bedrock erodibility, the correlations between the conjugate jointing resulting from deformation, tributary drainage outlets, and the preferential erosion/channel formation along these fractures can thus dovetail with the idea of

There is evidence of colluvial deposits in divide, but whether this was sufficient to divert the creek up-dip into Narrows is uncertain.

> Or the creek was diverted because it encountered more-resistant bedrock:

Some change in lithology could be sufficient to direct the creek up-dip into the

> Or the creek never reached the divide and has maintained its course through the Narrows

Perhaps because of the gentler dip at this location on monocline, the creek never migrated further down dip at the Narrows, and other geomorphic processes account for the erosion of strike valley through Halls Divide

Take Away Points

References

Sanders, D., Wischounig, L., Gruber, A., & Ostermann, M. 2014, Inner gorge-slot canyon system produced by repeated stream incision (eastern Alps): Significance for development of bedrock